

## BOE Management Bureau of Ocean Energy Management

## BOEM Activity Update to the Mid-Atlantic Fishery Management Council

**Kirby Rootes-Murdy & Seth Theuerkauf** 

Office of Renewable Energy Programs

February 7, 2024

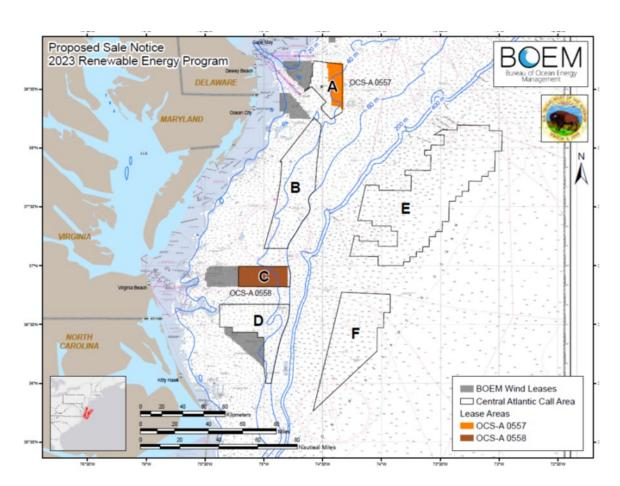
### **Topics to be Covered**

- Proposed Sale Notice (PSN) for Central Atlantic Wind Energy Areas (WEAs)
- New York Bight Programmatic Environmental Impact Statement (EIS)
- Status Updates for Coastal Virginia Offshore Wind (CVOW) and Empire Wind
- Status of Fisheries Mitigation Guidance
- Questions and Requests



### **Central Atlantic: Proposed Lease Areas**

- Proposal Sale Notice published on December 11, 2023.
  - OCS-A 0557: approx. 101,443 total acreage,
     26.4 nm from Delaware Bay
  - OCS-A 0558: approx. 176,505 total acreage,35 nm from Chesapeake Bay
- Public comments due no later than February
   12, 2024
- Lease sale #1 anticipated in Summer 2024
- Anticipating second round of Planning and Leasing to address remaining needs for Central Atlantic states (sale #2 in 2025-2026)

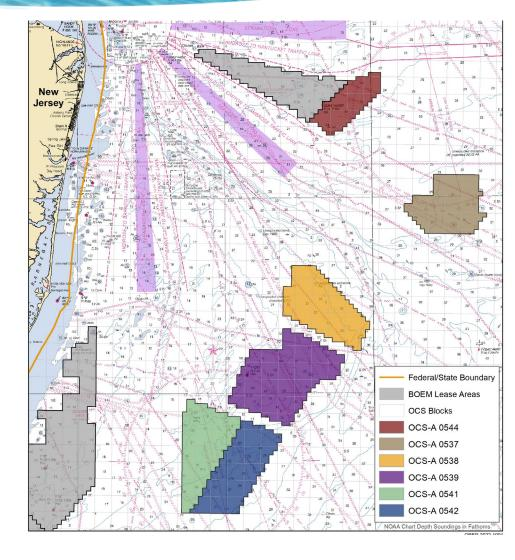


https://www.boem.gov/renewable-energy/state-activities/central-atlantic

## **NY Bight Programmatic EIS**

- BOEM published a Notice of Availability (NOA) for the NY Bight Draft Programmatic Environmental Impact Statement (PEIS) on January 12, 2024.
  - Comments due by February 26
  - Multiple upcoming public meetings:
    - (Tonight) February 7: Stony Brook, NY
    - o (Tomorrow) February 8: Toms River, NJ
    - (Next week) February 13: Virtual

https://www.boem.gov/renewable-energy/state-activities/new-york-bight





## Status Update: Coastal Virginia Offshore Wind - Commercial (CVOW)

#### Record of Decision

o October 30, 2023

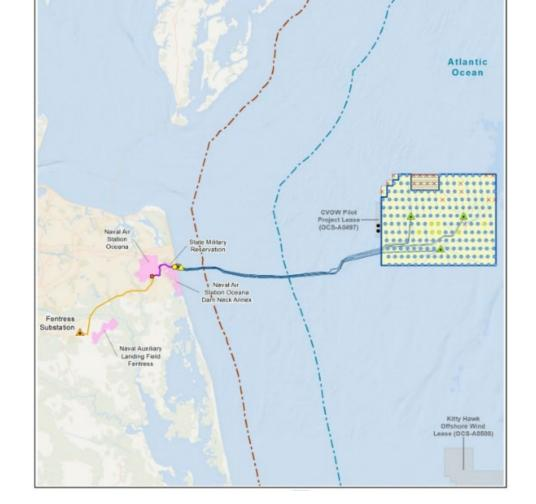
#### Preferred Alternatives selected

- (Alt B) Revised layout to accommodate the Fish Haven and Navigation
- (Alt D-1) Onshore Habitat Impact Minimization

#### Next Steps

- COP Approved January 28, 2024
- FDR/FIR to be submitted

https://www.boem.gov/renewable-energy/state-activities/CVOW-C





## **Status Update: Empire Wind**

#### Record of Decision

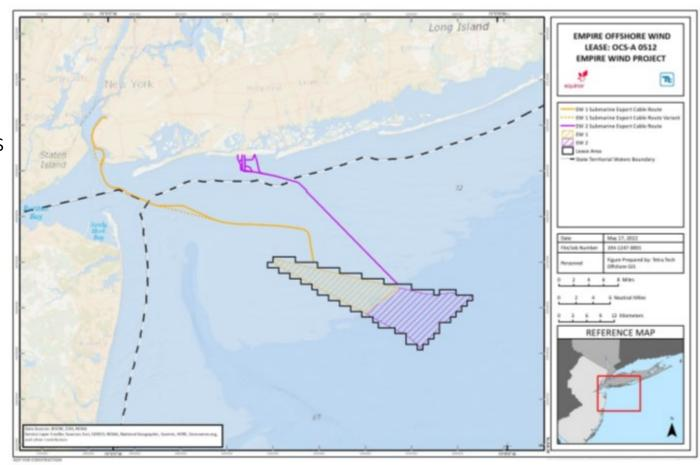
November 21, 2023

#### Preferred Alternatives selected

- (Alt C-1) Gravesend Anchorage Area
- (Alt D) Submarine Export Cable Route Options to Minimize Impacts on the Sand Borrow Area
- (Alt F) Wind Resource Optimization w/modifications for Environment and Technical Considerations
- (Alt G) Cable Bridge Cross of Barnums Channel
- (Alt H) Dredging for EW 1 Export Cable Landfall

#### Next Steps

COP Approval scheduled for Feb 21, 2024



https://www.boem.gov/renewable-energy/state-activities/empire-wind



## **Fisheries Mitigation Guidance Development**

- The comment period on the Draft Fisheries Mitigation Guidance closed on Aug. 22, 2022.
- Input from Tribal Nations: concluded in the summer of 2023
- Final guidance
  - Plan to complete in 2024
  - Planning to hold public meeting after guidance document is released to review changes based on public comment.

<u>https://www.boem.gov/renewable-energy/request-information-reducing-or-avoiding-impacts-offshore-wind-energy-fisheries</u>





## **Completed/Recently Awarded Fisheries Studies**

- Recently completed Studies
  - Squid and Black Sea Bass Acoustic Study

https://espis.boem.gov/final%20reports/BOEM 2022-004.pdf

#### Ongoing Studies

Nature Inclusive Design Study

https://www.boem.gov/sites/default/files/documents/environment/environmental-studies/Evaluating%20Effectiveness%20of%20Nature%20Inclusive%20Design%20Materials 0.pdf

Connectivity Study

https://www.boem.gov/sites/default/files/documents/environment/environmental-studies/Exploring%20the%20Connectivity%20Among%20Offshore%20Wind%20Turbines\_0.pdf





# BOE M Bureau of Ocean Energy Management

Thank you!